

Create Green Smart Cities Based on Sustainable Technologies

STADT CEO Daewuk Kim

Head: 618, D-Center1976, 307, Waryong-ro, Seo-gu, Daegu

Business Division/Research Center: 1106, Private Tower 1st, 165, Magokjungang-ro, Gangseo-gu, Seoul

 $Branch: 3 rd\ Floor, Dongjin\ Building, 11-31,\ Yongji-ro\ 169 be on-gil,\ Seongsan-gu,\ Changwon-si,\ Gyeongsangnam-do$

Business Registration Number 664-81-01665

Call Head: +82-53-721-6268 | Business Division/Research Center: +82-2-6958-6268 | Branch: +82-70-4639-6460

E-mail sks@stadt.co.kr

Copyright 2024. all rights reserved.



STADT BROCHURE

Sustainable Technology And Digital Transformation For The Smart & Inclusive City



INDEX

01

Company Introduction

- 1. Greeting
- 2. Company Information

02

Company Organization Chart and Business Performance

- 1. Organization Chart
- 2. Status of manpower retention by sector
- 3. History
- 4. Business Performance

03

Business Field

- 1. Urban Microclimate
- 2. Urban Environmental Planning
- 3. City Information
 - Data Construction
 - System Development
 - Unmanned Aerial Vehicle(UAV)

04

Service Consulting and Product Introduction

- 1. Service Consulting and Product Introduction
- 2. Company Location

Greeting

For smart technology and digital transformation STADT starts.

Smart windway and heat island evaluation technology for creating a sustainable and future-oriented urban environment, Digital GHG inventory construction technology for Zero Carbon City, Drone/LiDAR filming and smart image analysis technology for 3D measurement and analysis of urban space, DB construction and analysis technology using GIS for data-oriented future city decision-making, we started smart city consulting as our main business field through the synthesis of all these technologies, necessary for efficient digital transformation of the future city.

City is a dynamic space that is always changing.

This is because the characteristics of a city must be analyzed through systematic and scientific techniques to properly predict the future.

Experts for this have gathered at STADT. And we will start, for a human-friendly future city.

"STADT, Start!!!"

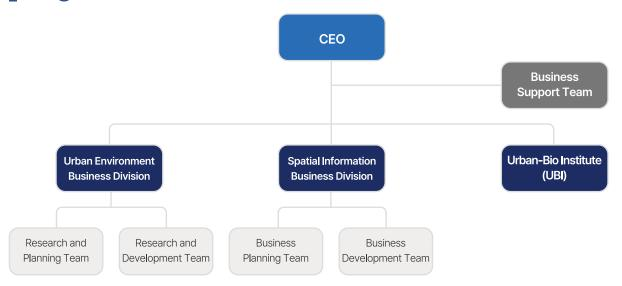
STADT CEO Daewuk Kim



Company Information

Business Field	Software Development and Supply GIS Application Software Development Supply Building Portal and Internet Information GIS R&D Services / Other Engineering R&D Business Technical Research Service / Academic Research Service Environmental Engineering / Design, and Aeronautical Photography Business			
Year of Establishment	January 15, 2020			
Address	Head: 307, Waryong-ro, Seo-gu, Daegu Business Division/Research Center: 165, Magokjungang-ro, Gangseo-gu, Seoul Branch: 11-31, Yongji-ro 169beon-gil, Seongsan-gu, Changwon-si, Gyeongsangnam-do			
Contact Information	Head: 053-721-6268 Business Division/Research Center: 02-6958-6268 Branch: 070-4639-6460 Fax: 053-721-6269			

Organization Chart



Status of Manpower Retention by Sector

(Unit : Person)

Category		Total	Specialization			Nieke
Position	Education	Total	Urban Engineering	Environmental Plan	Spatial Information	Note
Director	DrIng.	2	1	-	1	
Head Researcher	Ph.D.	3	1	1	-	
	MSc.		-	-	1	
Senior Researcher	Ph.D.	4	-	2	-	
	MSc.		-	-	2	
Junior Researcher	Bachelor	2	-	1	1	
Assistant Researcher	Bachelor	1	-	-	1	
Researcher	Bachelor	3	-	1	2	
Total		15	2	5	8	6 Ph.D.

History

2020.01	Established STADT
2020.04	Software business operator report (KOSA)
2020.05	Established a R&D department (Future City Research Team)
2020.06	Venture company confirmation registration
2020.11	Signed MOU with Yangju-si, Gyeonggi-do
2021.03	Selected as a social venture company
2021.08	Relocation of head office (Knowledge Industry Complex - D-Center 1976)
2021.11	Registered as business using ultra-light planes (Busan Regional Office of Aviation)
2022.07	Windmap v1.0's GS certification
2022.09	Particulate matter spread prediction system and method patent applicationn and patent application



Business Performance

2020

Pyeongtaek-si / Gumi-si

Pyeongtaek-si/Gumi-si Baramgil Forest Establishment Project Site Selection Adequacy Analysis and Creation Effect Prediction

Daegu Green Environment Support Center(1st)

Daegu-si spatial information-based life-friendly pariculate matter monitoring system establishment research task

Daegu-si

Analysis and Preliminary Design of Urban Windways and Forest Creation Project in Daegu-si

National Park Research Institute

Valuing national park ecosystem services

Buk-gu, Ulsan

GIS Status Analysis of Urban Regeneration Activation Areas in Buk-gu, Ulsan

National Institute of Disaster and Safety

A study for the continuous operation and improving the effectiveness of the active fault map system

Gwangju-si/Wonju-si, Jeungpyeong-gun

Windway analysis for urban wind ventilation forest planning

Ulsan-si

Analysis of Windways for the Creation of Urban Windway Forest in Ulsan-si



MSIT/MOIS

Establishment of real-time particulate matter monitoring and response system tailored to resident living space

Daegu Gyeongbuk Research Institute

Establishment of GIS DB for urban management direction research according to urban spatial structure reorganization

Seoul-si

Connection and visualization of climate statistics map in Seoul

Daegu Green Environment Support Center(2nd)

Daegu Metropolitan City's spatial information-based life-friendly pariculate matter monitoring system establishment research task

Daegu Green Environment Support Center(2nd)

Daegu Metropolitan City's spatial information-based life-friendly pariculate matter monitoring system establishment research task

Gwangju Regional Meteorological Agency

Development of climate impact information utilization technology according to urban environment changes

Ministry of SMEs and Startups

Development of spatial information-based windway simulation technology for prediction of fine dust spread

2022

Daegu Green Environment Support Center

A study on the carbon absorption effect of urban forest in Daegu-si

Daegu Gyeongbuk Research Institute

Establishment and analysis of safety DB related to Daegu-si safety management heavy equipment plan

Yanqiu-si

Yangju-si windway model development and data set construction method consulting

Jeonju-si

Development of meteorological and climate information production technology in Jeonju-si

Daegu Green Environment Support Center(Dalseo-gu, Daegu-si)

A study on the establishment of carbon neutrality strategy in Dalseo-gu, Daegu-si

2023

Daegu Green Environment Support Center

Establishing informatization strategies for managing and operating Geo-IoT-based systems for small air emission prevention facilities

Gwangju-si and Jeonju-si Regional Meteorological Offices

Development of Convergence Service Using Urban Weather and Climate Information in Jeonju-si

Dalseo-gu, Daegu-si

Operation of integrated management system for fine dust using IoT

Gyeongnam Research Institute

Construction of World Geological Theme Park in Hapcheon Unseok Collision Zone Analysis of Development Site and Visual Data Production Service

National Institute of Disaster and Safety

Development of Disaster Site Image Data Collection and Situation Information Search Model

Gyeonggi-do Provincial Office of Education

Establishment of Future Early Childhood Experience Education System Using Intelligent IoT at Northern Gyeonggi-do Early Childhood Experience Education Center ISP Establishment Service

Busan Institute of Science and Technology

Analysis of GIS Basic Data for the Improvement of the Development Restricted Zone System in Buulgyeong






Urban Microclimate

The use of windway plays an important role in urban thermal environment management. This is the best technological alternative to the new climate system. We are conducting more objective and reliable research by analyzing urban windway changes and thermal environment based on geographic information.

01 Windway Analysis

Urban-scale windway analysis can be used to analyze and predict the results through windway simulation, and use this information to pre-evaluate future climate change caused by environmentally friendly urban and regional development and to support decision-making.



02 Thermal Environment Analysis

Through thermal environment simulation, we analyze and evaluate changes in land cover, increased artificial arrangement, building materials, trees, shading, and urban thermal environment.

Urban Environmental Planning

Promote rational urban development through consulting on ecological city construction technology. We are improving the quality of citizens' lives by analyzing essential landscapes and pre-analyzing privacy violations according to the right to sunlight.

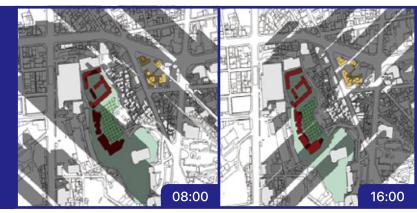


Smart City Consulting & Carbon Neutrality & Landscape Planning

Smart city master plan and basic design services are provided in consideration of the needs of urban development agents. We develop carbon neutrality and landscape planning in compliance with the landscape planning guidelines.

Analysis of the Right to Sunlight

Quantify the results of solar simulation through real-life 3D modeling.







Data Construction

We provide big data services by building sophisticated structured data based on real coordinates and shape information. It also collects spatial and video information and provides various analysis, services, and statistical information data.





Statistical Information



01BIG DATA

Analyze your data production environment and build the best big data service environment and data through association with your data.

Collection



ON-LINE

Storage



Save Physica Location **Processing**



Data Structure by DB Design

Analysis

Data Analysis

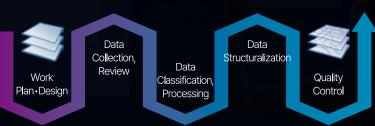
by Algorithm

Visualization



Display chart/map data

Build data using structured and unstructured data and provide the best data for analysis with the characteristics required.



02SPATIAL INFO.

03 VIDEO INFO. Provides high-quality data by utilizing satellite images and images obtained from special camera equipment.



Aerial Image



Video



Special Image

We use various spatial statistical techniques to generate statistical information and produce various types of user-friendly data.



Мар Туре



Numerical Type



Categorical Type

04STATISTICAL
INFO.

System Development

Spatial information systems are a field that combines location and attribute information data into topography, oceans, and various objects to provide customized customer service centered on 2D and 3D space. STADT is constantly pioneering new paradigms.



OSolution

Our best workforce in spatial information develops solutions to meet customer needs and provides reliable and professional customized product services in a variety of environments.



02 Service

Based on open source-oriented software and 2D~4D spatial information at the highest level of technology, we provides the services required by various fields and institutions.



03 Integration

We use our own solutions and data to successfully carry out projects and create optimal information by building a complete system from system planning to implementation.



04 Management

Based on professional work experience and know-how in operating the system, a stable and efficient system management system is established to operate and manage the system with the best performance and quality.







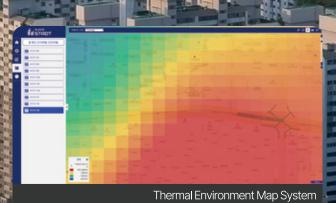





IoT-Based Fine Dust Monitoring System



Digital Twin Utilization System





Urban Climate Change Utilization System



Unmanned Aerial Vehicle

We're collecting information, LiDAR It is pioneering a new path in the drone field through observation and special drone production.

High-Resolution Imaging

Leveraging state-of-the-art technology and equipment, the installation of full-frame lenses based on 3-axis stabilization gimbals provides high-precision data acquisition and accurate centimeter-scale information collection data

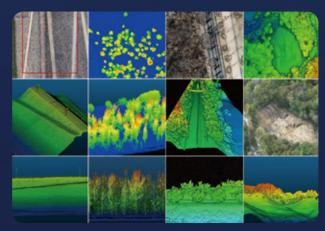
Also utilizes the Real-Time Kinectics (RTK) method to obtain high-precision spatial information image data without errors.



02 LiDAR Observation

Aerial LiDAR surveying techniques are used to measure the ground arrival time of the pulsed laser to calculate the spatial position of the reflection point, thereby extracting three-dimensional information. This creates accurate numerical models for facilities and topographic properties.


In addition, it has the advantage of being able to quickly acquire high-altitude observational information and three-dimensional information.



03 Data Processing

It uses real-time mobile positioning to provide highquality image data and 3D model data based on error-free image information.

The LiDAR observation information can be obtained as 3D PointCloud data as it is, and the data processing know-how and technology are utilized to generate and provide basic data for various decision-making.



O4 Performing Special Tasks

For tasks utilizing drones for industrial equipment operations and special missions, customized drones are built and prototyped through device development and operational equipment customization.

We support special tasks of drones in various fields such as tree batteries, water quality measurement, delivery, event support, bridge inspection, and control of loading defects.



Service Consulting and Product Introduction



Daegu Metropolitan City's spatial information-based life-friendly pariculate matter monitoring system establishment research task

Daegu Green Environment Support Center



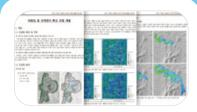
Valuing national park ecosystem services

National Park Research Institute



A study for the continuous operation and improving the effectiveness of the active fault map system

NDMI



Yangju-si windway model development and data set construction method consulting

Yangju City Hall



A study on the establishment of carbon neutrality strategy in Dalseo-gu, Daegu

Daegu Green Environment Support Center



Policy Establishment Research Service for the Application for Carbon Neutrality City Designation

Gimpo City, Gyeonggi Province

STADT WindMap



STADT WindMap is a user-friendly wind road analysis tool that is a simulation solution that can predict wind flow and fine dust spread, and is GS-certified by the Korea Information and Communication Association (TTA).



Reporting Solution

Provides windway analysis results to users in report forms, such as tables and graphs.



Cold Wind Analysis

It analyzes and predicts the flow and generation of cold wind based on topography and land use.



Pollution Diffusion Analysis

It provides analysis on the spread of pollutants such as fine dust and hazardous chemicals.

14 STAD

HUMANE and PROSPEROUS environment of the future city

STADT will create smart and inclusive city.

Directions

